Capturing 360 degree street level imagery



Johnson County, KS MAGIC 2022



Introduction

Shannon Porter AIMS Manager

Kevin Skridulis GIS Project Analyst



Johnson County Kansas





Johnson County Kansas

- Is about 500 square miles
 - 301/176 Sq miles (Incorp/Unincorp)
- Population over 631,000
- Still a mix of Urban/Rural



Outline of Presentation

- Background
- RFP
- Preparation for Project
- Demo of Street View GeoCycloramas
- JPG Cut Outs
- Lessons Learned/First Impressions



History

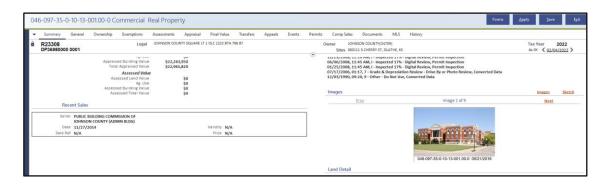


12/03/1993

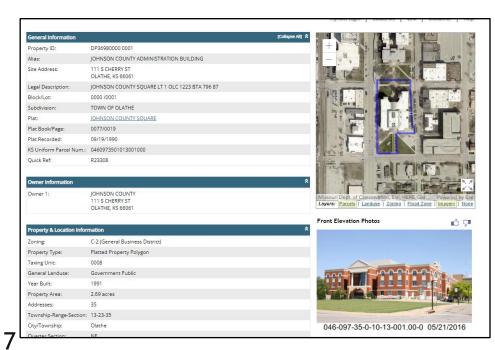


12/03/1993

Why Street Level Imagery?











Previous Image Collection



2022 Project

 Knew this would be different than our past projects.

 Tyler Technologies, our past vendor, had stopped doing such projects, sold their vans, and partnered with Cyclomedia



2022 Image Collection





RFP

- Issued RFP in May 2021
- Knew this project could be more than just JPG images.
- Had RFP selection committee include representatives from Waster Water, Public Works and one of the local Cities.



RFP

- Received three responses
- Had two firms in for interviews
 - Tyler Technologies\Cyclomedia
 - iLOOKABOUT (dba Apex)
 - Centillion Solutions (not interviewed)
- Awarded to Cyclomedia/Tyler Techologies



Project Prep Miles from our existing Street Centerline file

ST_CLASS	Road Type	Miles
1	Local	2,168
2	Collector	462
3	Thoroughfare	875
4	Highway	310
		3,815

Without Highways we came up with 3,500 miles to drive.



Project Prep Roads





Project Prep Commercial Areas





Project Prep JPG Creation

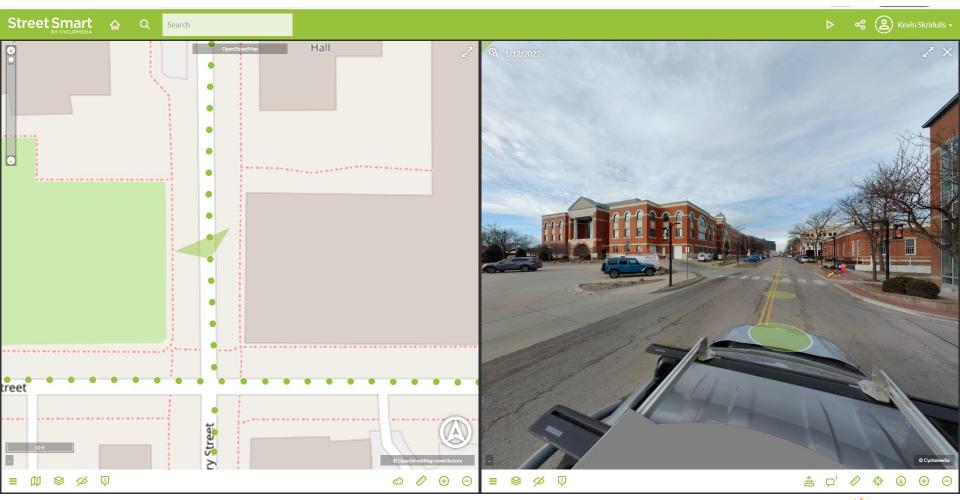
- In Orion have an automated routine that would select a JPG from the GeoCycloramas.
- Extract our own stills from the Street View software.
- Have Cyclomedia extract the cut outs.



Project Prep Informing the Public

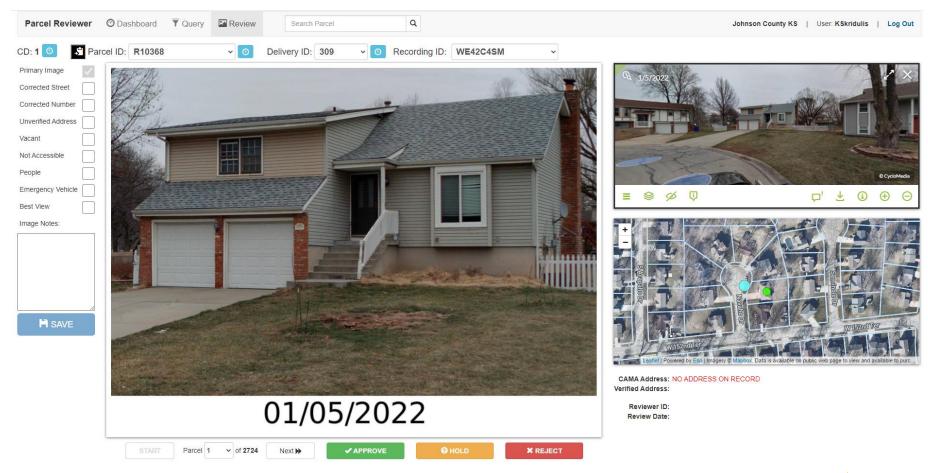
- Worked with our Public Information Office
- Press Releases, Social Media, and organizing media access.
 - Channel 41
- Informed Law Enforcement.
- Posting weeks shooting locations on Appraiser web site.

Demo





JPG Cut Outs





Lessons Learned First Impressions

- Best time to capture imagery.
- New Road Centerline file for this project.
- GeoCycloramas too early to tell.
- Internal shoots in between six-year County shoots?
- JPG Quality Just received and evaluating
- Field collection was much faster than past projects.

Questions or comments?

Kevin Skridulis GIS Project Analyst 913-715-0171 Kevin.Skridulis@jocogov.org

Shannon Porter
AIMS Manager
913-715-2105
Shannon.Porter@jocogov.org

https://aims.jocogov.org

